## **COMHAIRLE NAN EILEAN SIAR**

The Town and Country Planning Scotland Act 1997 – Section 36(1)

**Town and Country Planning General Development Procedure Order 2013 Regulation 16** 

Planning Register - Part 1

**Application Details** 

Reference Number 24/00321/PPD Date registered as valid 27/08/2024

Description of Development Siting of container for storage associated with Balallan

Hall

Address or description of location to

which the development relates Balallan Hall, Balallan, Lochs, Isle of Lewis

Co-ordinates N 920 740, E 128 669

Applicant Name Kinloch Community Council per Ms Sandra Macdonald

Applicant Address 11 Keose Glebe, Isle of Lewis, HS2 9JX

Agent name (if applicable) Ms Marion Maclennan

Agent Address (if applicable) 5 Balallan, Lochs, Isle of Lewis, HS2 9PN

The above application summary is accompanied by plans and drawings sufficient to describe the development and where relevant any design statement.

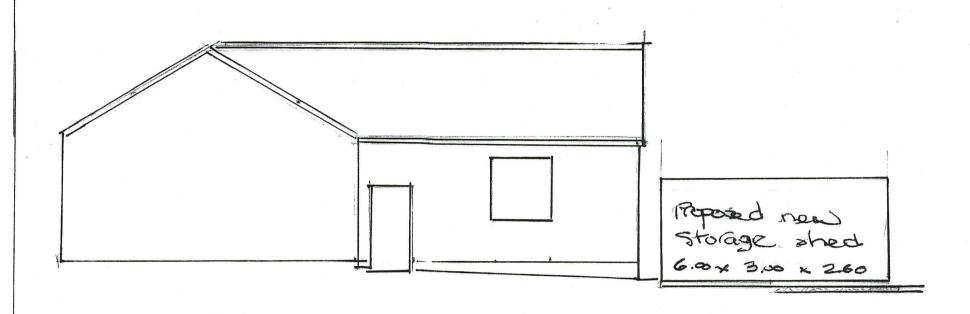
Important Note: on Tuesday 07 November 2023, Comhairle nan Eilean Siar experienced a criminal cyber incident and is working with Police Scotland, the Scottish Government and the National Cyber Security Centre to investigate the matter.

The Online Planning Portal remains unavailable as does our suite of integrated software and hardwaresystems. In order to enable access by the wider public to application documents and consult upon planning applications, interim systems have been put inplace on the temporary website of Comhairle nan Eilean Siar, including a rudimentary facility to display a limited number of documents per application.

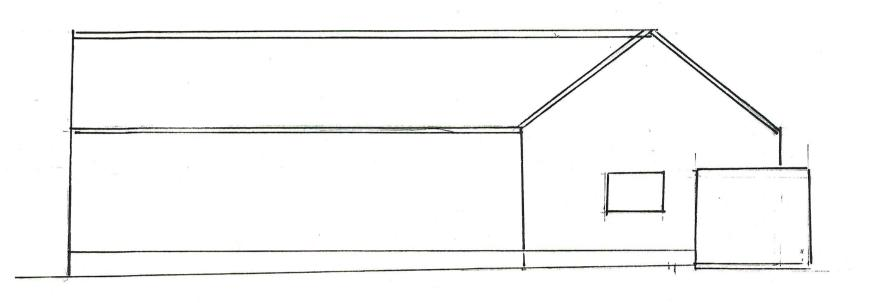
Any party wishing to view the application file in full may do so at the offices of Comhairle nan Eilean Siar at Sandwick Road, Stornoway Isle of Lewis, HS1 2BW or Balivanich, Isle of Benbecula. HS7 5LA, ordinarily between 9am and 5pm Monday to Friday (excluding public and local holidays). It is recommended that in advance of visiting an office to view an application that you make an appointment by sending an email to planning@cne-siar.gov.uk

## BALALLAN AND DISTRICT RECREATION HALL

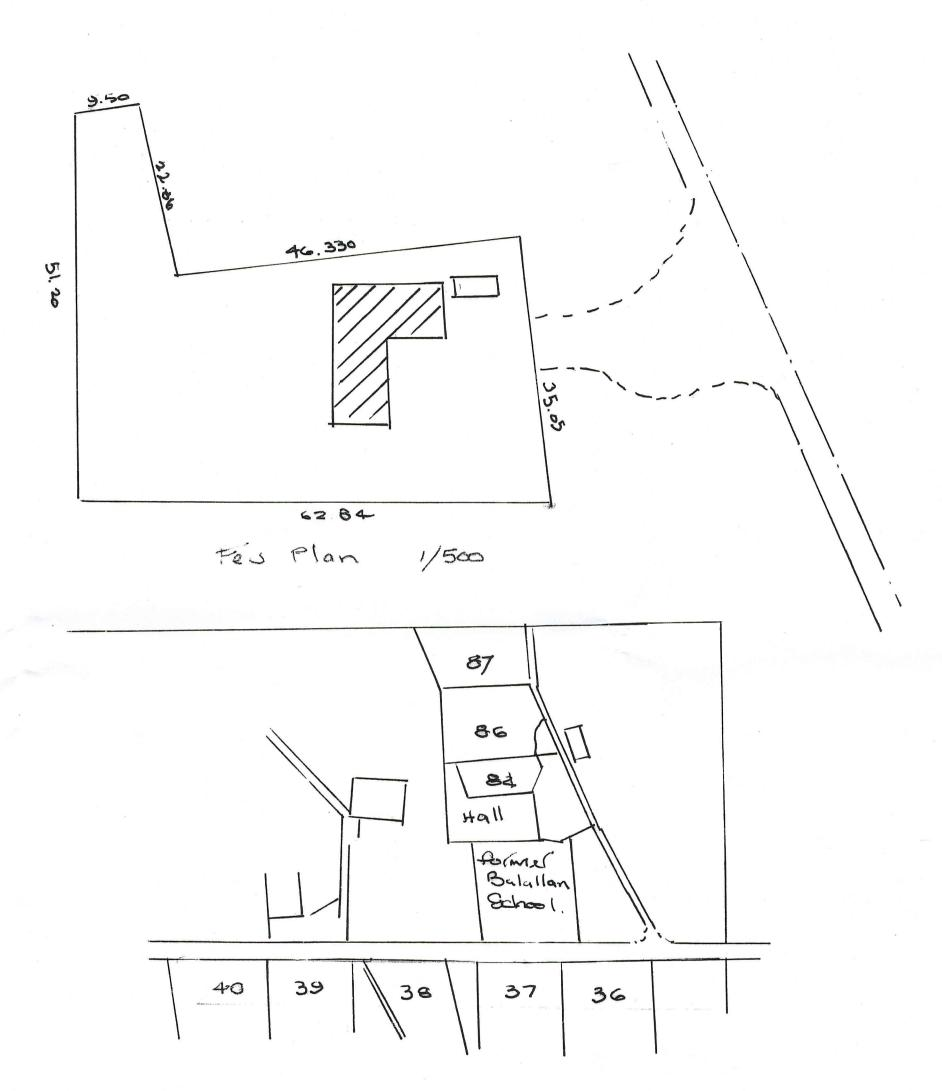








East Elevation 1/100



LOCATION Pun 1/2500