

COMHAIRLE NAN EILEAN SIAR

The Town and Country Planning Scotland Act 1997 – Section 36(1)

Town and Country Planning General Development Procedure Order 2013 Regulation 16

Panning Register - Part 1

Application Details

Reference Number 24/00301/PPD Date registered as valid 16/08/2024

Description of Development Change of use of land to increase curtilage of existing bus

garage by creation of additional hard standing area Garage, Cameron Terrace, Lochs Road, Isle of Lewis

Address or description of location to

which the development relates

Applicant Name Mr Roddy Macdonald, Lochs Motors Ltd
Applicant Address Cameron Terrace, Lochs Road, Isle of Lewis

Agent name (if applicable) Scott Paterson, Isledraw

Agent address (if applicable) Tabhaigh, Keose, Isle of Lewis, HS2 9JT

The above application summary is accompanied by plans and drawings sufficient to describe the development and where relevant any design statement.

Important Note: on Tuesday 07 November 2023, Comhairle nan Eilean Siar experienced a criminal cyber incident and is working with Police Scotland, the Scottish Government and the National Cyber Security Centre to investigate the matter.

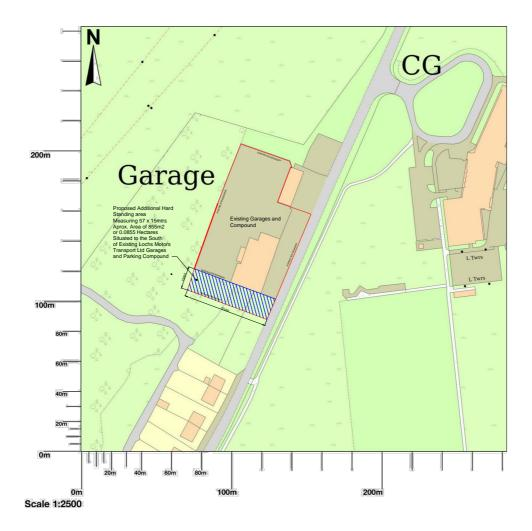
The Online Planning Portal remains unavailable as does our suite of integrated software and hardwaresystems. In order to enable access by the wider public to application documents and consult upon planning applications, interim systems have been put inplace on the temporary website of Comhairle nan Eilean Siar, including a rudimentary facility to display a limited number of documents per application.

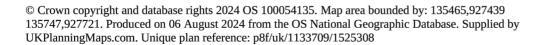
Any party wishing to view the application file in full may do so at the offices of Comhairle nan Eilean Siar at Sandwick Road, Stornoway Isle of Lewis, HS1 2BW or Balivanich, Isle of Benbecula. HS7 5LA, ordinarily between 9am and 5pm Monday to Friday (excluding public and local holidays). It is recommended that in advance of visiting an office to view an application that you make an appointment by sending an email to planning@cne-siar.gov.uk






Lochs Motor Transport Ltd, Cameron Terrace, Leurbost, Isle Of Lewis, HS2 9PE



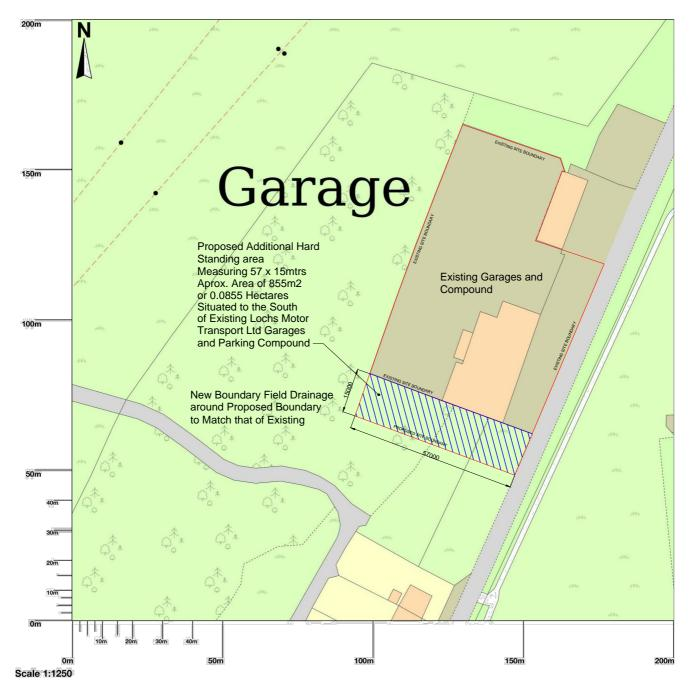








Lochs Motor Transport Ltd, Cameron Terrace, Leurbost, Isle Of Lewis, HS2 9PE



© Crown copyright and database rights 2024 OS 100054135. Map area bounded by: 135441,927478 135641,927678. Produced on 09 February 2024 from the OS National Geographic Database. Supplied by UKPlanningMaps.com. Unique plan reference: p4e/uk/1056936/1423830



Note

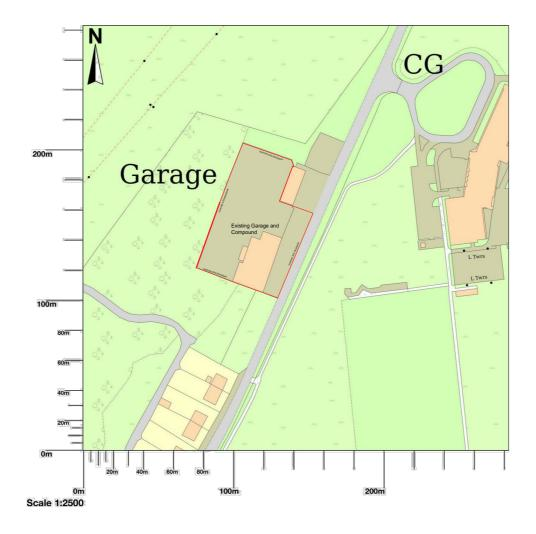
Existing Garage Compound Consisting of Parking Capacity for 30 Large to Medium sized Vehicle With Space for Safe Vehicle Turning and Manoeuvring.

Proposal to Include Capacity for additional 10no. Large Vehicles With Additional Space for Safe Vehicle Turning and Manoevring.





Lochs Motor Transport Ltd, Cameron Terrace, Leurbost, Isle Of Lewis, HS2 9PE



Note:

Existing Garage Compound Consisting of Parking Capacity for 30 Large to Medium sized Vehicle With Space for Safe Vehicle Turning and Manoeuvring.

© Crown copyright and database rights 2024 OS 100054135. Map area bounded by: 135465,927439 135747,927721. Produced on 06 August 2024 from the OS National Geographic Database. Supplied by UKPlanningMaps.com. Unique plan reference: p8f/uk/1133709/1525308

