COMHAIRLE NAN EILEAN SIAR

The Town and Country Planning Scotland Act 1997 – Section 36(1)

Town and Country Planning General Development Procedure Order 2013 Regulation 16

Planning Register - Part 1

Application Details

Reference Number 24/00286/PPD Date registered as valid 09/08/2024

Description of Development Change of use of land to site 2 no. pods for holiday

accommodation and parking

Address or description of location to

which the development relates Bothies, 24 Ballantrushal, Isle of Lewis

Co-ordinates N 953 392, E 137,734

Applicant Name Mr Innes Smith, Hebridean Spaces
Applicant Address 5C Achmore, Isle of Lewis, HS2 9DU

Agent name (if applicable) N/A
Agent Address (if applicable) N/A

The above application summary is accompanied by plans and drawings sufficient to describe the development and where relevant any design statement.

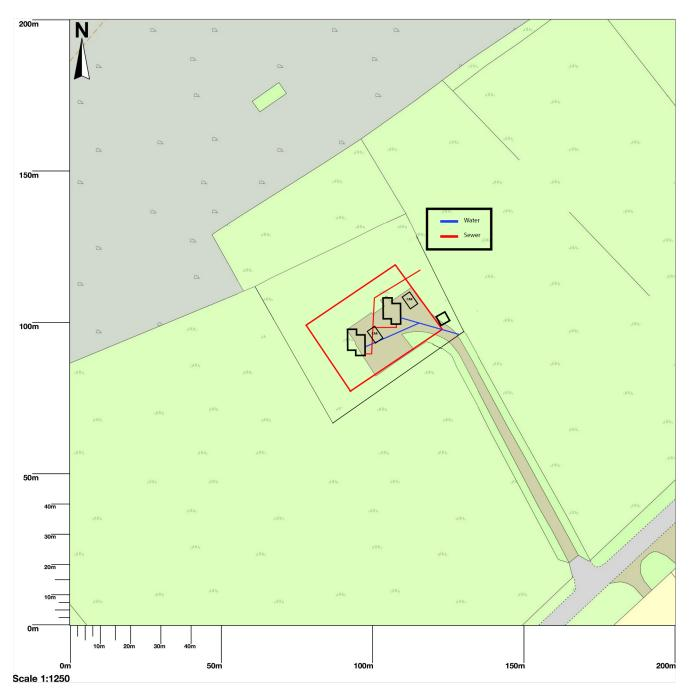
Important Note: on Tuesday 07 November 2023, Comhairle nan Eilean Siar experienced a criminal cyber incident and is working with Police Scotland, the Scottish Government and the National Cyber Security Centre to investigate the matter.

The Online Planning Portal remains unavailable as does our suite of integrated software and hardwaresystems. In order to enable access by the wider public to application documents and consult upon planning applications, interim systems have been put inplace on the temporary website of Comhairle nan Eilean Siar, including a rudimentary facility to display a limited number of documents per application.

Any party wishing to view the application file in full may do so at the offices of Comhairle nan Eilean Siar at Sandwick Road, Stornoway Isle of Lewis, HS1 2BW or Balivanich, Isle of Benbecula. HS7 5LA, ordinarily between 9am and 5pm Monday to Friday (excluding public and local holidays). It is recommended that in advance of visiting an office to view an application that you make an appointment by sending an email to planning@cne-siar.gov.uk



24 Ballantrushal, Isle Of Lewis, HS2 0RG

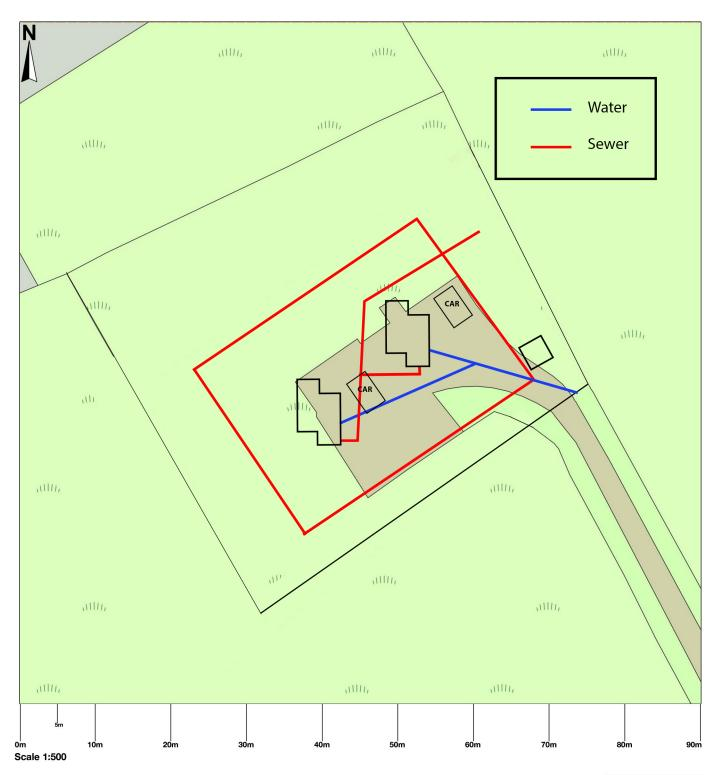


© Crown copyright and database rights 2024 OS 100054135. Map area bounded by: 137627,953296 137827,953496. Produced on 25 July 2024 from the OS National Geographic Database. Supplied by UKPlanningMaps.com. Unique plan reference: p4f/uk/1129209/1519296





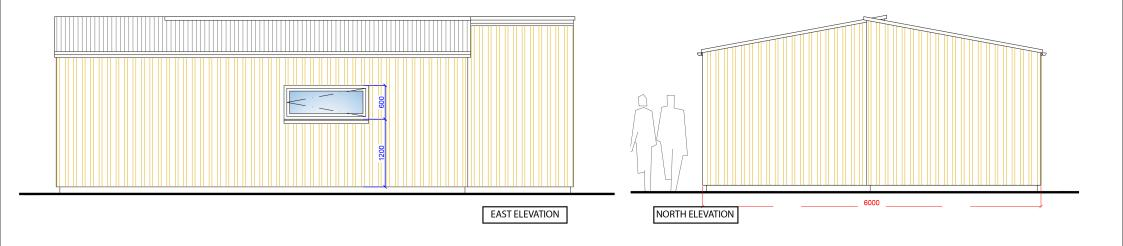
24 Ballantrushal, Isle Of Lewis, HS2 0RG




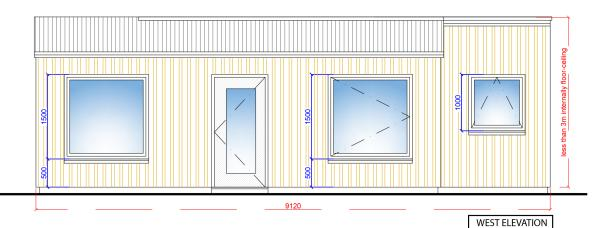
© Crown copyright and database rights 2024 OS 100054135. Map area bounded by: 137682,953351 137772,953441. Produced on 25 July 2024 from the OS National Geographic Database. Supplied by UKPlanningMaps.com. Unique plan reference: b90f/uk/1129209/1519293

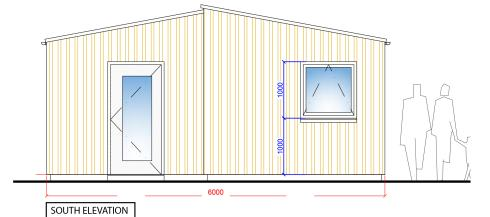


PROPOSED ELEVATIONS









Ballantrushal Bothy


SCALE: 1-50 @ A3

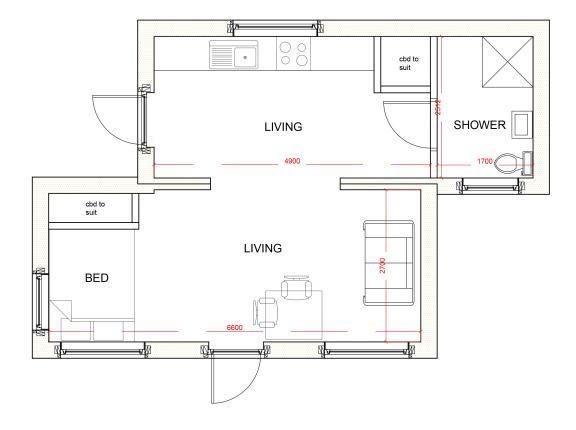
Proposed Materials

Roof: Red corrugated sheet metal, 10 degree pitch Walls: Plain Scottish larch, vertical board on board Windows: White UPVC

Prefabricated insulated timber framed onto concrete slabz

PROPOSED FLOOR PLAN





Baile an Truiseil

Proposed bothy floor plan

Scale: 1-50 @ A3