COMHAIRLE NAN EILEAN SIAR



The Town and Country Planning Scotland Act 1997 – Section 36(1)

Town and Country Planning General Development Procedure Order 2013 Regulation 16

Planning Register – Part 1

Application Details

Reference Number24Date registered as valid12Description of DevelopmentDevelopment

24/00275/PPD 12/08/2024 Demolish existing conservatory and erect single storey extension 'Kinnoull', Scott Road, Tarbert, Isle of Harris, HS3 3DL N 900 053, E 115, 537 Ms Pippa Gardner

Address or description of location to which the development relates Co-ordinates Applicant Name Applicant Address Agent name (if applicable) Agent Address (if applicable)

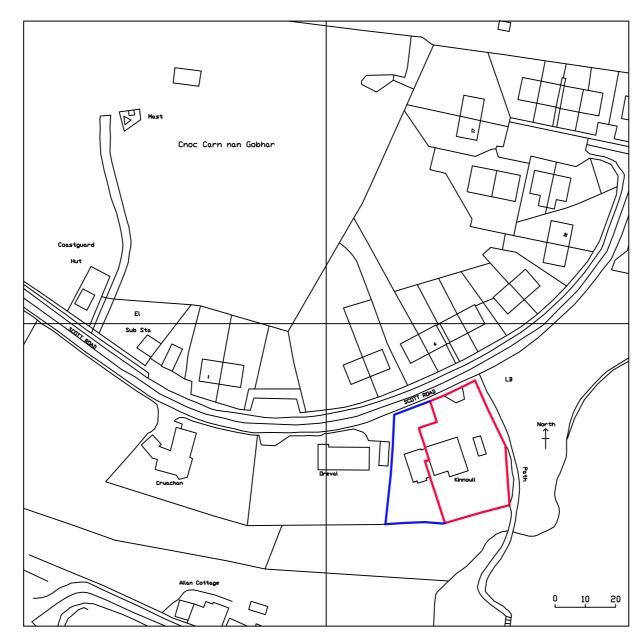
11 Maxwell Drive, Glasgow, G41 5DR Cameron Louro Ltd Per Mr John Cameron 59 Greenbank Road, Edinburgh, EH10 5RX

The above application summary is accompanied by plans and drawings sufficient to describe the development and where relevant any design statement.

Important Note: on Tuesday 07 November 2023, Comhairle nan Eilean Siar experienced a criminal cyber incident and is working with Police Scotland, the Scottish Government and the National Cyber Security Centre to investigate the matter.

The Online Planning Portal remains unavailable as does our suite of integrated software and hardwaresystems. In order to enable access by the wider public to application documents and consult upon planning applications, interim systems have been put inplace on the temporary website of Comhairle nan Eilean Siar, including a rudimentary facility to display a limited number of documents per application.

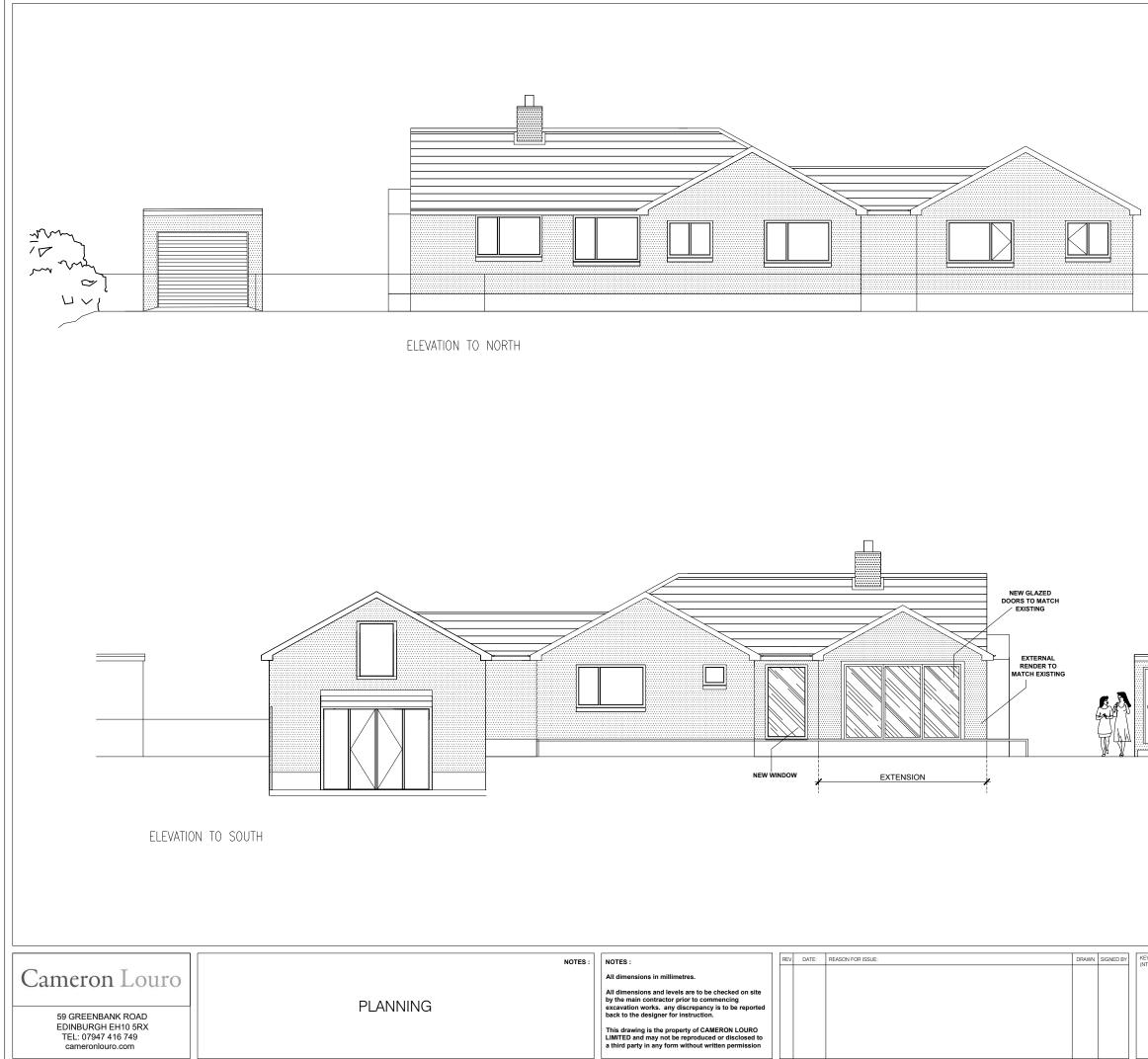
Any party wishing to view the application file in full may do so at the offices of Comhairle nan Eilean Siar at Sandwick Road, Stornoway Isle of Lewis, HS1 2BW or Balivanich, Isle of Benbecula. HS7 5LA, ordinarily between 9am and 5pm Monday to Friday (excluding public and local holidays). It is recommended that in advance of visiting an office to view an application that you make an appointment by sending an email to <u>planning@cne-siar.gov.uk</u>



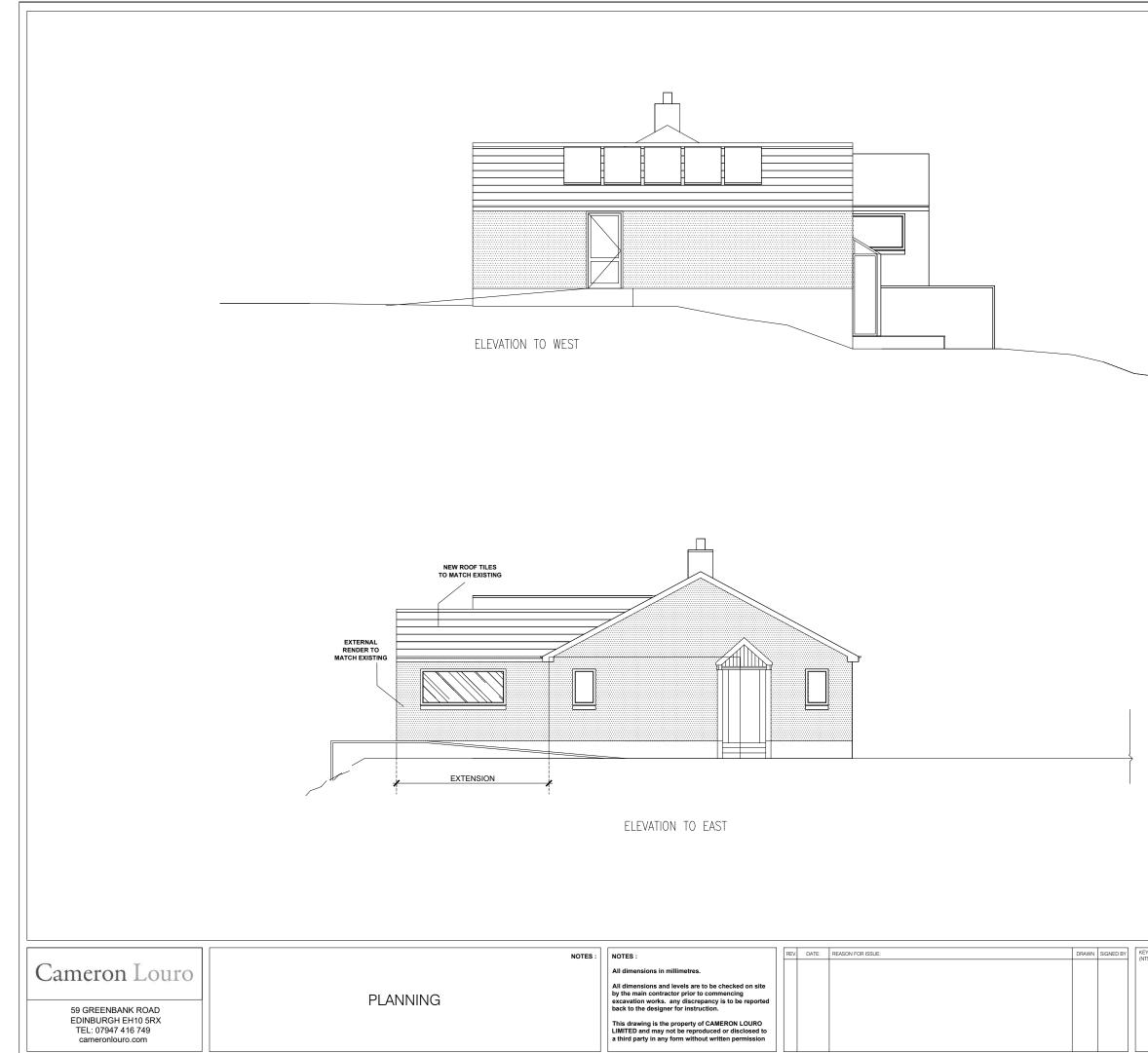
LOCATION PLAN 1.1250

	LOCATION P	LAN 1.1250			
S9 GREENBANK ROAD EDINBURGH EH10 5RX TEL: 07947 416 749 cameronlouro.com	NOTES : PLANNING	NOTES : All dimensions in millimetres. All dimensions and levels are to be checked on site by the main contractor prior to commencing excavation works. any discrepancy is to be reported back to the designer for instruction. This drawing is the property of CAMERON LOURO LIMITED and may not be reproduced or disclosed to a third party in any form without written permission	REV. DATE: REASON FOR ISSUE:	DRAWN SIGNED BY	PROJECT ITILE KINNOULL DRAWING TITLE LOCATION PLAN DATE 30.06.24 JC 1.1250 PROJECT NUMBER REVISION 2403 001 00





0	tru si
EY LOCATION PLAN VTS)	UIIIIIII I I I I I Om 1m 2m 3m 4m 5m
	A3



EV LOCATION PLAN VTS)	Image: Constraint of the second sec	

