COMHAIRLE NAN EILEAN SIAR

The Town and Country Planning Scotland Act 1997 – Section 36(1)

Town and Country Planning General Development Procedure Order 2013 Regulation 16

Planning Register - Part 1

Application Details AMENDED PROPOSAL

Reference Number 24/00057/PPD Date registered as valid 14/02/2024

Description of Development Demolish existing building and erect new single storey

dwelling

which the development relates New House, 7 Steinish, Isle of Lewis

Co-ordinates N 933 889, E 144 930

Applicant Name Mr Dan Maclennan, Lewis Builders Ltd
Applicant Address Rigs Road, Stornoway, Isle of Lewis, HS1 2RF

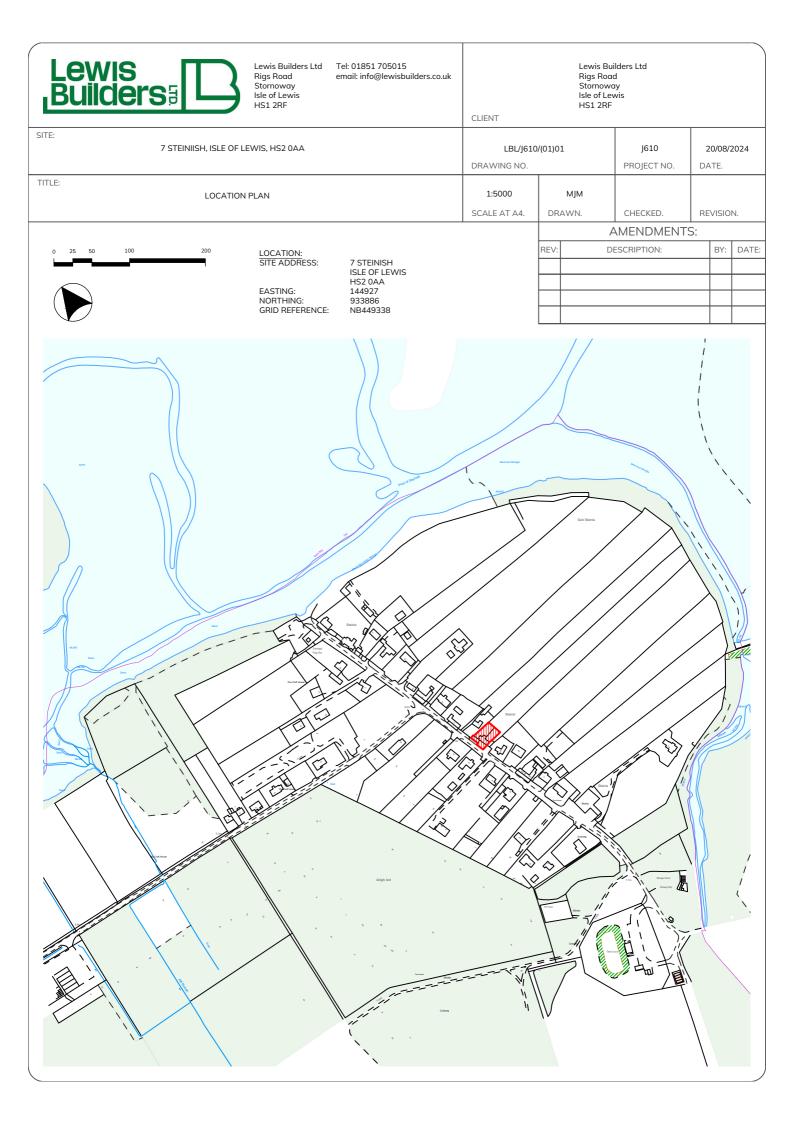
Agent name (if applicable) N/A
Agent Address (if applicable) N/A

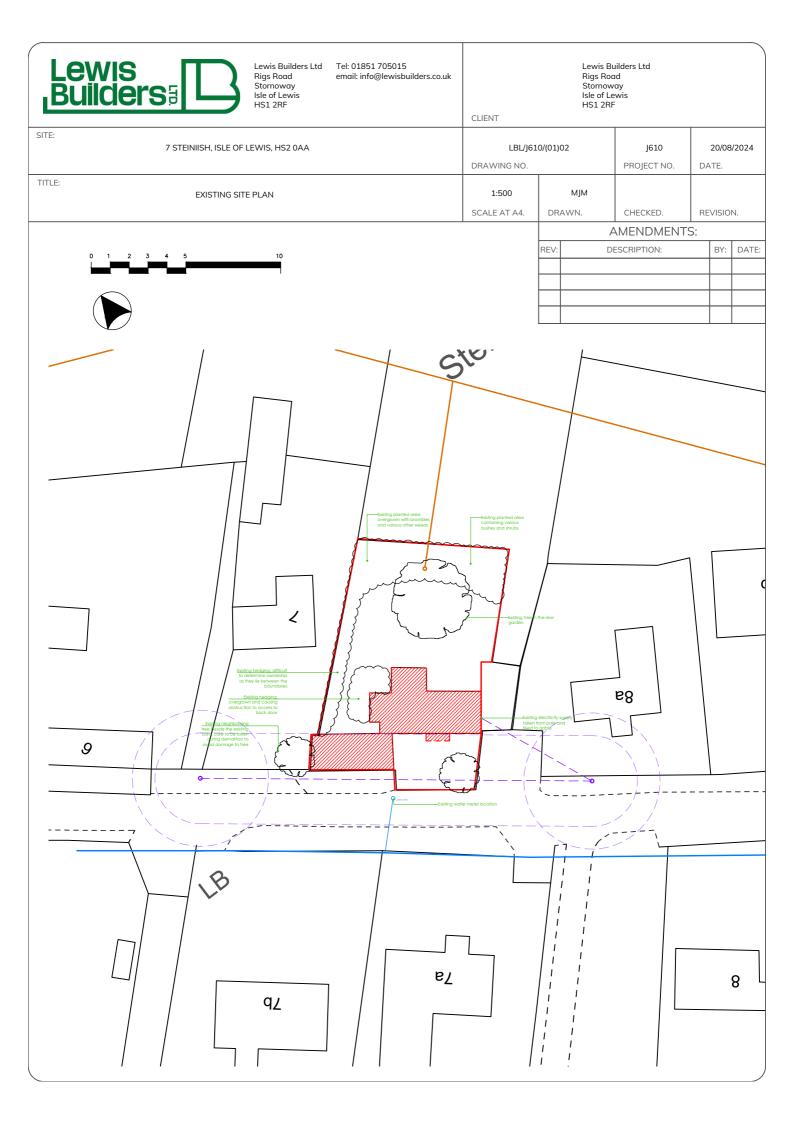
The above application summary is accompanied by plans and drawings sufficient to describe the development and where relevant any design statement.

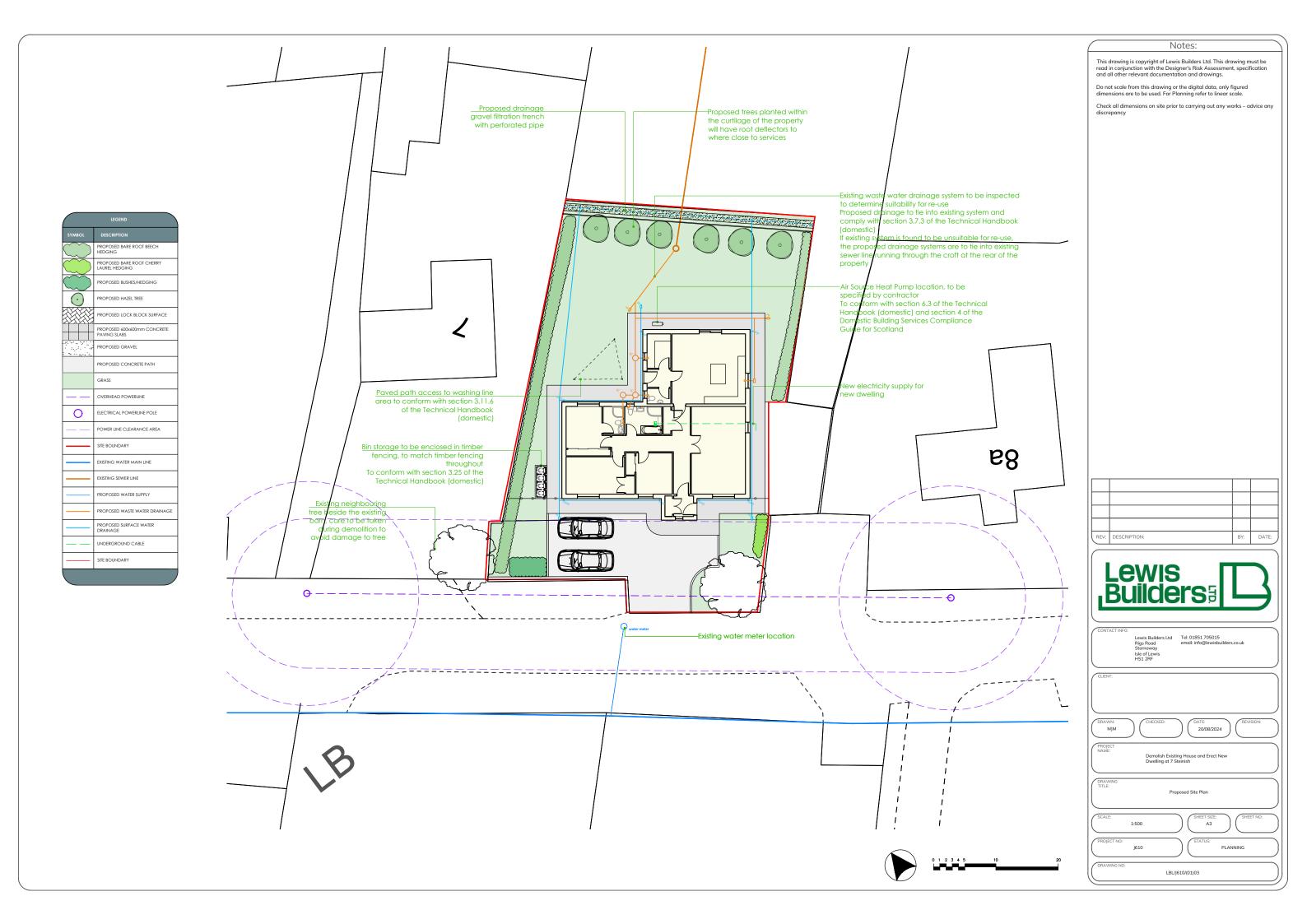
Important Note: on Tuesday 07 November 2023, Comhairle nan Eilean Siar experienced a criminal cyber incident and is working with Police Scotland, the Scottish Government and the National Cyber Security Centre to investigate the matter.

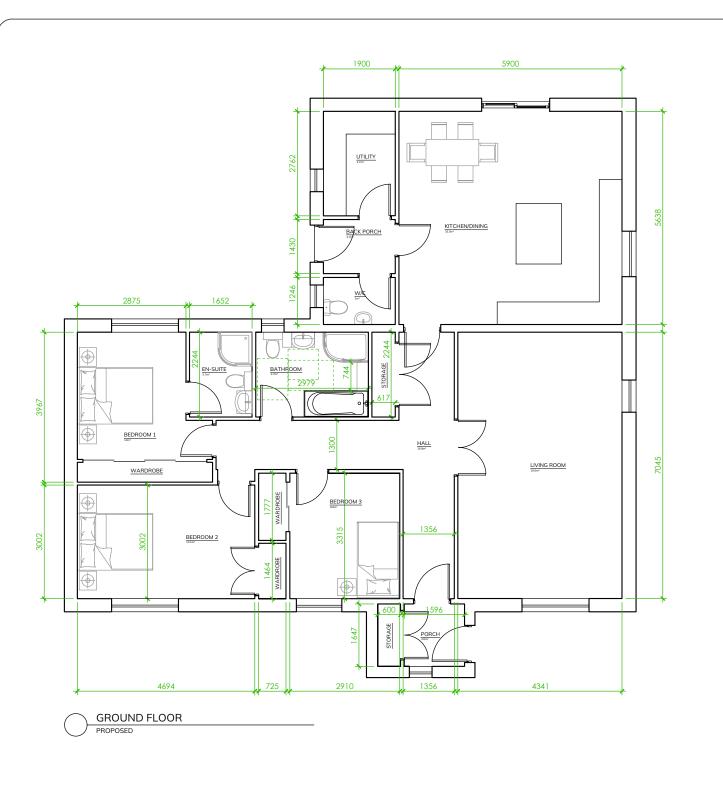
The Online Planning Portal remains unavailable as does our suite of integrated software and hardwaresystems. In order to enable access by the wider public to application documents and consult upon planning applications, interim systems have been put inplace on the temporary website of Comhairle nan Eilean Siar, including a rudimentary facility to display a limited number of documents per application.


Any party wishing to view the application file in full may do so at the offices of Comhairle nan Eilean Siar at Sandwick Road, Stornoway Isle of Lewis, HS1 2BW or Balivanich, Isle of Benbecula. HS7 5LA, ordinarily between 9am and 5pm Monday to Friday (excluding public and local holidays). It is recommended that in advance of visiting an office to view an application that you make an appointment by sending an email to planning@cne-siar.gov.uk

















Notes:

This drawing is copyright of Lewis Builders Ltd. This drawing must be read in conjunction with the Designer's Risk Assessment, specification and all other relevant documentation and drawings.

Do not scale from this drawing or the digital data, only figured dimensions are to be used. For Planning refer to linear scale.

Check all dimensions on site prior to carrying out any works – advice any discrepancy

FLOOR AREAS					
REFERENCE	GROSS EXTERNAL AREA (GEA)	GROSS INTERNAL AREA (GIA)	NET INTERNAL AREA (NIA)		
GROUND FLOOR	172.4m²	151.6m²	146.5m²		

REV:	DESCRIPTION:	BY:	DATE:



NTACT INFO:

Lewis Builders Ltd Tel: 01851 705015
Rigs Road email: info@lewisbuilders.c
Stornoway
Isle of Lewis

MAMVN:

MJM

CHECKED:

DATE:

20/08/2024

REVISION:

NAME:

Demolish Existing House and Erect New

Dwelling at 7 Steinish

TLE: Proposed Floorplans and Elevations

SCALE:
1:100
SHEET SIZE:
A3
SHEE

J610 PLANNING

LBL/J610/(01)04